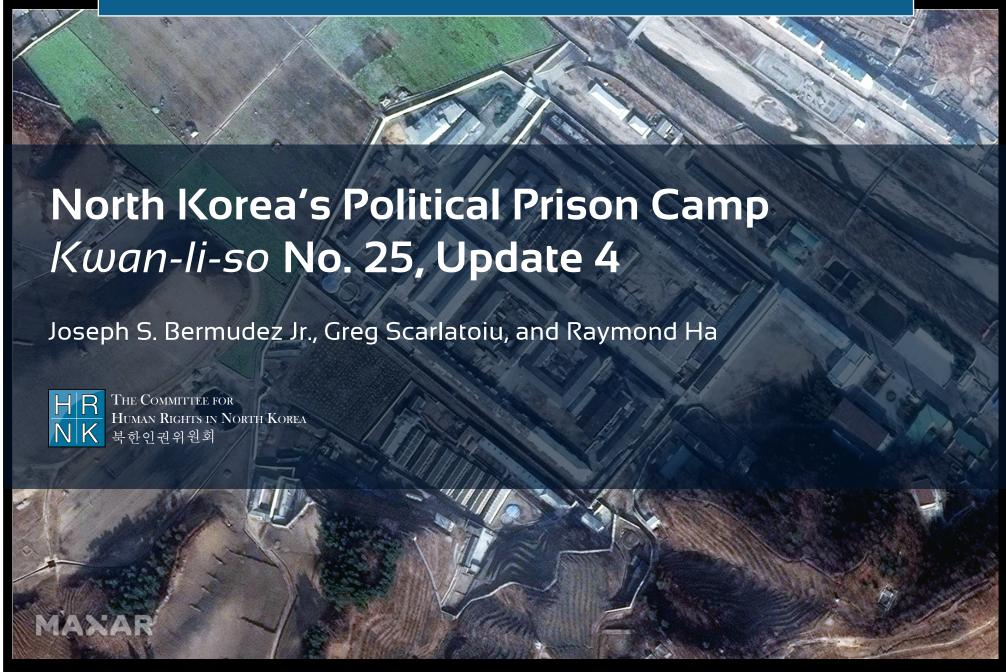
## **FEBRUARY 17, 2024**









#### Location:

Susŏng-dong, Ch'ŏngjin-si, Hamgyŏng-bukto (Susŏng neighborhood, Ch'ŏngjin City, North Hamgyŏng Province)

CenterPoint Coordinates: 41.834384°N, 129.725280°E

Date of Report: February 17, 2024

Date of Imagery Used: November 22, 2023

### Size of Facility:

- 0.98 km² (0.38 mi²)
- 1,810 m by 1,240 m (1,979 yd by 1,356 yd)

### **Executive Summary**

This report is part of a comprehensive long-term project undertaken by HRNK to use satellite imagery and former detainee interviews to shed light on human suffering in the Democratic People's Republic of Korea (DPRK, more commonly known as North Korea) by monitoring activity at political prison facilities throughout the nation.<sup>1</sup>

This report provides an abbreviated update to our previous reports on a long-term political prison commonly identified by former detainees and researchers as *Kwan-li-so* no. 25<sup>2</sup> by providing details of significant activity observed between 2021 and 2023.<sup>3</sup>

For this report, HRNK analyzed commercial pan-sharpened multispectral satellite images of *Kwan-li-so* no. 25 and its immediate environment taken in November 2023, focusing on the following physical features.<sup>4</sup>

- Security perimeters (internal and external), 8 entrances (internal and external), and approximately 45 guard positions<sup>5</sup>
- Main prison
- Headquarters, administration, barracks, and support facilities
- Activity in the immediate environment of the facility
- Walled compounds

Based on an analysis of these physical features, political prison camp (*kwan-li-so*) no. 25, established around 1968, remains an operational prison.

Ongoing activity and good maintenance within and in areas immediately surrounding the

prison indicate that *Kwan-li-so* no. 25 is a mature and well-maintained facility by North Korean standards.

Satellite imagery coverage of the facility and previous interviewee testimony continue to indicate that the prison's economic activity consists of a combination of agricultural production and light industrial manufacturing (i.e., bicycles, wood products, and other products) using forced labor.<sup>6</sup>

Despite analysis of extensive satellite imagery of the prison during the last 11 years, HRNK is presently unable to confirm or deny escapee and opensource reports that the prison has a prisoner population of approximately 5,000 people. Our analysis of the composition and physical size of the prison suggests that it could accommodate between 2,500 and 5,000 prisoners.

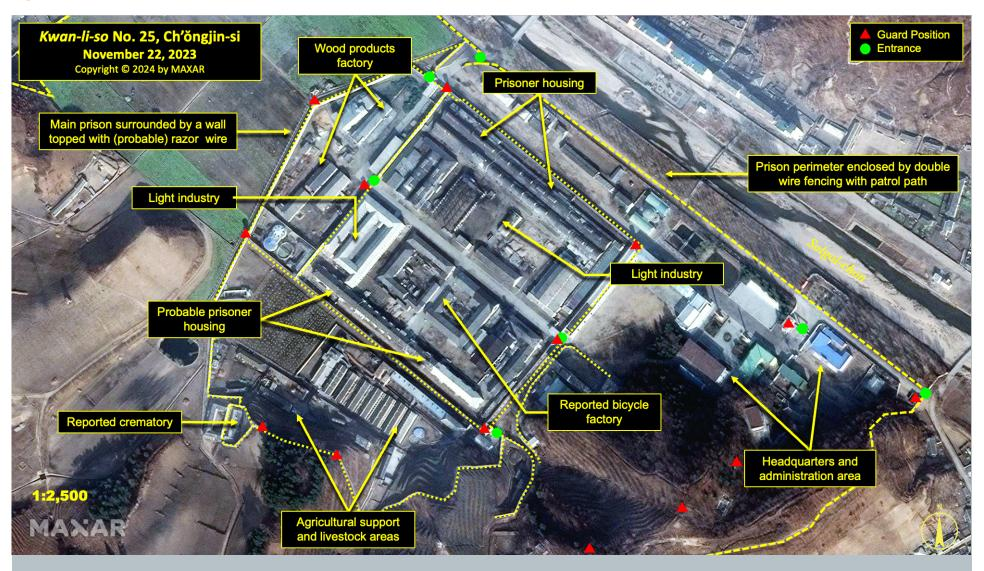


Figure 1





Figure 2



Close-up view of the main section and headquarters and administration area of Kwan-li-so no. 25 (November 22, 2023)



However, the population estimate could trend toward the higher end of the range as our composition analysis is anchored to bed count. Overcrowding from a lack of acommodation standards and human concerns can stretch the population estimate toward the high end of facility composition and dimension analysis. At any rate, reports dating from 2021 stating that the prison has a population of 41,000 appear to be exaggerated.<sup>7</sup>

As with our analytical caution presented in previous HRNK reports (such as North Korea's Chungsan No. 11 Detention Facility),8 it is important to reiterate that North Korean officials, especially those associated with the Korean People's Army, Ministry of Social Security, and various internal security organizations, clearly understand the importance of implementing camouflage, concealment, and deception (CCD) procedures to mask their operations and intentions.

### Location and Subordination

Kwan-li-so no. 25 (41.834384°N, 129.725280°E) is located outside the town of Susŏng-dong (수성동, 41.827222°N, 129.736111°E), Ch'ŏngjin-si (청진, Ch'ŏngjin City, 41.887222°N, 129.831944°E), Hamgyŏng-bukto (함경북도, North Hamgyŏng Province)—approximately 7.5 km northwest of Ch'ŏngjin and 458 km northeast of the capital city of P'yŏngyang.

Specifically, it is located on the south bank of the Solgol-ch'ŏn (i.e., Solgol stream) across from sections of the village of Susŏngdong, to which one foot and two road bridges connect it. The prison consists of a moderatesized walled compound, and headquarters, support, and guard housing areas.

It should be noted that although escapee descriptions of this facility's function and operations match that of other *kwan-li-so*,

the physical characteristics observed in satellite imagery are more representative of the country's *kyo-hwa-so* (long-term prison labor facilities). Escapee testimony about *Kwan-li-so* no. 25 indicates that it "houses political prisoners only, while those who committed economic crimes are not allowed into the facility."

This *kwan-li-so* is reported to be subordinate to the Ministry of State Security's (MSS) Prisons Bureau." It is likely under the control of the ministry's North Hamgyŏng Bureau, but it may be subordinate to the ministry's Ch'ŏngjin-si Bureau.

The MSS reports to the State Affairs Commission, which is chaired by Kim Jong-un, the General Secretary of the ruling Korean Workers' Party (KWP).<sup>12</sup> It was reported in June 2022 that Ri Chang-dae was appointed as the Minister of State Security, replacing Jong Gyong-taek.<sup>13</sup>

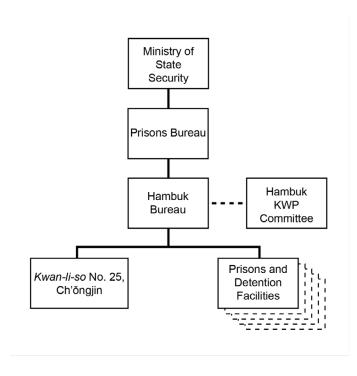
Jong was sanctioned by the U.S. Department of the Treasury in December 2018<sup>14</sup> and the European Union in March 2021<sup>15</sup> for his role in perpetrating human rights abuses as the Minister of State Security.

### Organization

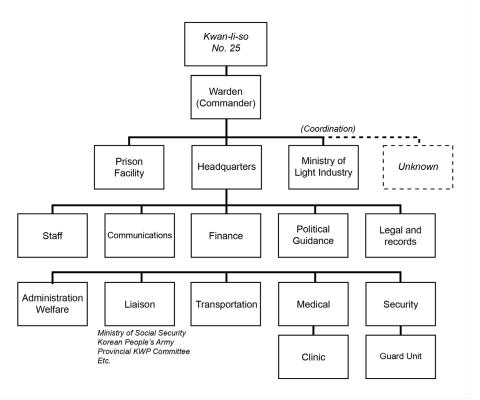
The organizational structure of *Kwan-li-so* no. 25 is likely similar to that of North Korea's other detention facilities, including its *kyo-hwa-so* prison labor camps.

A provisional organizational structure, based on publicly available information about how North Korea operates its detention facilities, is shown below. There is likely some level of coordination between *Kwan-li-so* no. 25 and the Ministry of Light Industry, but the camp's relationship with other organizations is unclear.





Ministry of State Security's North Hamgyong (Hambuk) Bureau (Original Work HRNK)



Organizational Structure of *Kwan-li-so* no. 25 - Provisional (Original Work HRNK)



There is limited information about the forced labor activities imposed on the prisoners at *Kwan-li-so* no. 25. Interviews with escapees indicate that prisoners at this facility have been engaged in agricultural production, furniture manufacturing, bicycle manufacturing, and other activities.

While unconfirmed, prisoners may also be used as forced labor outside the physical confines of the camp. It is also unknown whether there is any economic relationship between *Kwan-li-so* no. 25 and the light industrial facility (workshop) located immediately outside the northwest corner of the camp.

There are at least 3 military garrisons (likely for both active and paramilitary reserve forces) and 11 air defense artillery sites observed within 5 kilometers of the prison. These air defense sites are well positioned to provide protection to *Kwan-li-*

so no. 25. However, they should be understood as components of the integrated air defense of Ch'ŏngjin-si. 16

The closest air facility to Kwan-li-so no. 25 is the Korean People's Air Force's Sŭngam-ni Airbase, located approximately 18 kilometers to the south-southwest and a small partially complete air club/UAV airfield approximately 1 kilometer northwest.

Sŭngam-ni is a training base. Due to its mission, organization, and location, it almost certainly provides no support to *Kwan-li-so* no. 25. Likewise, the incomplete air club/UAV airstrip provides no support to *Kwan-li-so* no. 25.

While the prison is likely connected to the regional telephone network, it is likely via buried service, as no evidence of overhead service was identified in satellite imagery. The prison is connected to the regional electric

power grid via overhead high voltage power transmission cables that run from the prison to a substation approximately 1 kilometer to the southeast. The nearest rail facility is the rail station at Susŏng-dong, 800 meters to the east of the prison.

### **Minor Construction Activity**

Readers are encouraged to review the development of *Kwan-li-so* no. 25 between 2003 and 2021, as analyzed in our previous four reports on this facility.<sup>17</sup> This report only addresses major changes between 2021 and 2023.

Our analysis shows that the prison and associated agricultural and light industries were active from 2021 to 2023. This is indicated by ongoing maintenance of agricultural fields and orchards, the planting and harvesting of different crops over the years, movement of vehicles and supplies at the

camp's light industry facilities, and people observed throughout the facility.

Most changes observed to the physical infrastructure of *Kwan-li-so* no. 25 were minor in nature and typical of what had previously been observed at the prison. These changes include rearrangement, razing or construction of small structures, and minor adjustments of roads and trails.

Located in the southeastern corner of *Kwan-li-so* no. 25 is a small 690 m² (823 yd²) compound with a high security wall. Inside the compound is a 160 m² (190 yd²) single-story building. Approximately 100 meters to the east is a 115 m² (138 yd²) single-story building. Both structures were constructed during 2010 and remain today.

This walled compound is relatively isolated within the prison, and it is overlooked by 12 guard



Figure 3





Figure 4





Figure 5





positions. Moreover, its size and construction are not consistent with North Korean practices for the storage of heavy equipment or munitions. Therefore, the most reasonable explanation for the walled compound is that it is a high-security prison compound for prisoners of significant importance. The adjacent singlestory building is likely for guard or support personnel, as it is not enclosed by a high-security wall. These buildings have not changed noticeably since their construction and remain active

Sometime between February and August 2018, a second walled compound was constructed 50 meters to the east of the high-security compound. This approximately 198 m² (237 yd²) compound is surrounded by a security wall and contains an approximately 48 m² (57 yd²) building. The presence of an opening in the security wall suggests that it is not a high-security compound.

Although the purpose of this compound is unknown, its proximity to the existing high-security compound indicates a close association.

#### **Overall Assessment**

Taken in context with previous high-resolution satellite imagery analysis, analysis of recent high-resolution satellite imagery of *Kwan-li-so* no. 25 and its environment indicates the following.

- Kwan-li-so no. 25 remains an operational prison facility that has witnessed minor changes between 2021 and 2023. These changes appear to be typical of those observed at other North Korean detention facilities. It remains a mature and wellmaintained prison facility by North Korean standards.
- The current prisoner population is employed

to both maintain the agricultural fields, orchards, and livestock and to work in the prison's wood products and light industrial factories.

- Perimeter walls, fences, and gates are well maintained and in good repair.
- Guard positions are well positioned to provide overlapping fields-of-view of the prison and are well maintained and in good repair.
- Administrative buildings, barracks, housing, cultural buildings, support buildings, and grounds are well maintained and in good repair.
- The grounds and buildings (i.e., wood products factory, light industrial facility, and prisoner housing) of the central compound

- appear to be moderately well maintained and in a moderate state of repair.
- The wood products and light industrial factories appear to be operating, as suggested by the presence of various numbers of vehicles, supplies, and the changing size and shape of the associated wood chip/sawdust piles.
- All agricultural fields are well-defined, maintained, and irrigated. The fields to the north of the prison have crops under cultivation through almost all four seasons of the year.
- The livestock structures are well maintained and in use.
- There is likely both an important economic and social relationship between *Kwan-li-so* no. 25 and the adjacent villages of Susŏngdong and Songgong-ni.



 It is unknown if there is any economic relationship between Kwan-li-so no. 25 and the light industrial facility (workshop) immediately outside the northwest corner of the prison.

## **Background for Context**

The United Nations Commission of Inquiry on Human Rights in North Korea (UN COI) determined that "crimes against humanity have been committed in North Korea, pursuant to policies established at the highest level of the State."<sup>18</sup>

Many of these crimes against humanity take place against persons detained in political and other prisons—persons who the Commission determined are among the "primary targets of a systematic and widespread attack" by the North Korean regime, 19 including murder, enslavement, torture, imprisonment, rape, forced

abortions and other sexual violence, persecution on political grounds, and the enforced disappearance of persons.

According to the UN COI, "The unspeakable atrocities that are being committed against inmates of the *kwan-li-so* political prison camps resemble the horrors of camps that totalitarian States established during the twentieth century."<sup>20</sup>

Based on research conducted by HRNK, seven trends have defined the human rights situation under the Kim Jong-un regime:

- an intensive crackdown on attempted defections;
- a restructuring of the political prison camp system, with some facilities closer to the border with China being shut down, while inland facilities have been expanded, and construction of internal highsecurity compounds within the prisons;

- the sustained, if not increased, economic importance of the political prison camps;
- 4. the disproportionate oppression of women by North Korean officials. Women have assumed primary responsibility for the survival of their families and thus represent the majority of those arrested for peceived wrongdoing at the jangmadang markets, or for "illegally" crossing the border;
- an aggressive purge of senior officials, aimed at consolidating the leader's grip on power;
- 6. targeting of North Korean escapees; and
- increased focus on eliminating "anti-reactionary" thoughts.

While commercially available satellite imagery allows the outside world to see guard positions and often people, for example in political prison camps, the full extent of Kim Jong-un's human rights violations in the camps remains hidden. Nevertheless, the continued monitoring of such camps provides a way to shed some light on the abuses endured by North Korea's most vulnerable its political prisoners, who are oppressed through unlawful arrest, detention, torture, inhospitable prison conditions, sexual violence, and public and private executions.



#### **Look Ahead**

HRNIK will continue to use satellite imagery to assess the operational status of North Korea's political prison camps (kwan-li-so), including kwan-li-so no. 14, 15, 16, and 18. This analysis will be augmented with escapee testimony and open-source information whenever possible, and it will also seek to identify major changes at these facilities.

North Korea's intensified crackdown on attempted escapes and the consumption & distribution of foreign information may have been accompanied by the reorganization or expansion of key detention facilities.

In addition, HRNIK will seek to develop a more complete picture of North Korea's network of detention facilities by looking beyond the *kwan-li-so* and the *kyo-hwa-so* to examine other types of facilities through satellite imagery.

### Things to Watch

- How have North Korea's detention facilities changed amidst the Kim Jong-un regime's efforts to exert greater control over the population during and after the COVID-19 pandemic?
- The next report will provide updates on Camp 18.

### Note

This report was originally published on **Tearline** in partnership with the National Geospatial-Intelligence Agency (NGA) at <a href="https://www.tearline.mil/public\_page/prison-camp-25">https://www.tearline.mil/public\_page/prison-camp-25</a>.

Tearline is a congressionally supported publication platform that features unclassified geospatial intelligence from academic and non-profit contributors using open research and commercial imagery.

More information about **Tearline** can be found at <a href="https://www.tearline.mil/about-tearline">https://www.tearline.mil/about-tearline</a>.

#### Gazetteer

Ch'ŏngjin-si (청진시)

• 41.887222°N, 129.831944°E

Kwan-li-so No. 25

41.834384°N, 129.725280°E

Songgong-ni (송곡리)

• 41.843611°N, 129.715833°E

Susŏng-dong (수성동)

41.827222°N, 129.736111°E



#### **Endnotes**

- 1 Previous reports in the project can be found at <a href="https://www.hrnk.org/publications/hrnk-publications.php">https://www.hrnk.org/publications/hrnk-publications.php</a>.
- Joseph S. Bermudez Jr. et al., "North Korea Camp No. 25 Update 2" (Washington, D.C.: Committee for Human Rights in North Korea, Nov. 29, 2016). <a href="https://www.hrnk.org/uploads/pdfs/ASA\_HRNK\_Camp25\_Update2.pdf">https://www.hrnk.org/uploads/pdfs/ASA\_HRNK\_Camp25\_Update2.pdf</a>; Joseph S. Bermudez Jr. et al., "North Korea Camp No. 25 Update" (Washington, D.C.: Committee for Human Rights in North Korea, Jun. 5, 2014). <a href="https://www.hrnk.org/uploads/pdfs/Camp%2025%20Update%20Good.pdf">https://www.hrnk.org/uploads/pdfs/Camp%2025%20Update%20Good.pdf</a>; and Joseph S. Bermudez Jr. et al., "Satellite Imagery Shows Captives Inside Camp No. 25 in North Korea," <a href="https://www.hrnkinsider.org/2018/08/satellite-imagery-shows-captives-inside\_30.html">https://www.hrnkinsider.org/2018/08/satellite-imagery-shows-captives-inside\_30.html</a>.
- 3 Some interviewees and researchers have occasionally identified the facility as "Political Prison Camp 25," "Camp 25," or the "Susŏng-dong" *kyo-hwa-so* (long-term prison labor facility).
- The term "high resolution" in this report refers to digital satellite images with a ground sample distance (GSD) of less than 1 meter. The GSD is the distance between pixel centers when measured on the ground. Analog (film) satellite imagery is measured in ground resolution.
- 5 Given the small size of many of the guard positions and the limitations of satellite imagery, these numbers should be viewed as approximate.
- 6 Interview of former prisoner by HRNK, Seoul, April 23, 2019 (hereafter: Interview i33).
- Mun Dong Hui, "The Number of Inmates in North Korean Political Prisons Have Increased by at Least 20,000 Since March 2020," (original article in Korean) *Daily NK*, July 28, 2021. <a href="https://www.dailynk.com/english/number-inmates-north-korean-political-prisons-increased-at-least-20000-since-march-2020/">https://www.dailynk.com/english/number-inmates-north-korean-political-prisons-increased-at-least-20000-since-march-2020/</a>.
- Joseph S. Bermudez Jr. et al., "North Korea's Chungsan No. 11 Detention Facility" (Washington, D.C.: Committee for Human Rights in North Korea, Dec. 21, 2020). https://www.hrnk.org/uploads/pdfs/Chu%CC%86ngsan%20No\_%2011%20Detention%20Facility%20Web.pdf
- For a discussion of the difference between the two types of facilities, see David Hawk with Amanda Mortwedt Oh, *The Parallel Gulag: North Korea's "An-jeon-bu" Prison Camps* (Washington, D.C.: Committee for Human Rights in North Korea, 2017), 5-8. <a href="https://www.hrnk.org/uploads/pdfs/Hawk\_The\_Parallel\_Gulag\_Web.pdf">https://www.hrnk.org/uploads/pdfs/Hawk\_The\_Parallel\_Gulag\_Web.pdf</a>.
- Do Kyung-ok et al., *White Paper on Human Rights in North Korea 2015* (Seoul: Korea Institute for National Unification, 2015), 122. <a href="https://kinu.or.kr/eng/module/report/view.do?idx=1137548-nav\_code=eng1674806000">https://kinu.or.kr/eng/module/report/view.do?idx=1137548-nav\_code=eng1674806000</a>.
- Also known as the "Farm Bureau" and "Farm Guidance Bureau." See <a href="https://home.treasury.gov/policy-issues/financial-sanctions/recent-actions/20200513">https://home.treasury.gov/policy-issues/financial-sanctions/recent-actions/20200513</a>. The United Kingdom identifies "Bureau 7 of the MSS" [likely the Prisons Bureau] as part of its Global Human Rights sanctions regime. UK Foreign, Commonwealth & Development Office, Letter to HRNK, dated July 22, 2021.
- 12 According to Fyodor Tertitskiy, the MSS is under the *de facto* control of the Korean Workers' Party's (KWP) Organization and Guidance Department (OGD). Tertitskiy also states that the MSS became the Ministry for Protection of the State (국가보위성, *Guk-ga-bo-wi-sung*) in 2016 under Kim Jong-un. Fyodor Tertitsky, "How the North is Run: The Secret Police," *NK News*, July 24, 2018. <a href="https://www.nknews.org/pro/how-the-north-is-run-the-secret-police-2/">https://www.nknews.org/pro/how-the-north-is-run-the-secret-police-2/</a>.
- "North Korea's sweeping leadership reshuffle could signal policy changes to come," NKPro, June 16, 2022. <a href="https://www.nknews.org/pro/north-koreas-sweeping-leadership-reshuffle-could-signal-policy-changes-to-come/">https://www.nknews.org/pro/north-koreas-sweeping-leadership-reshuffle-could-signal-policy-changes-to-come/</a>. Jong Gyong-taek is also identified as Jong Kyong-Thaek, or 정경택. Jong has since been appointed as the director of the Korean People's Army General Political Bureau. See <a href="https://en.yna.co.kr/view/AEN20221208005000325">https://en.yna.co.kr/view/AEN20221208005000325</a>.
- U.S. Department of the Treasury, "Treasury Sanctions North Korean Officials and Entities in Response to Regime's Serious Human Rights Abuses and Censorship," December 10, 2018. https://home.treasury.gov/news/press-releases/sm568.



- Official Journal of the European Union 64, no. L 99 I (March 22, 2021): 7, 31. <a href="https://eur-lex.europa.eu/legal-content/EN/TXT/PDF/?uri=OJ:L:2021:099I:-FULL8from=EN">https://eur-lex.europa.eu/legal-content/EN/TXT/PDF/?uri=OJ:L:2021:099I:-FULL8from=EN</a>.
- 16 No surface-to-air missile (SAM) sites are observed within this area.
- Joseph S. Bermudez, Jr. et al., "North Korea's Political Prison Camp, *Kwan-li-so* No. 25, Update 3" (Washington, D.C.: Committee for Human Rights in North Korea, Sep. 30, 2021). <a href="https://www.hrnk.org/uploads/pdfs/Bermudez\_KLS25\_FINAL.pdf">https://www.hrnk.org/uploads/pdfs/Bermudez\_KLS25\_FINAL.pdf</a>; Joseph S. Bermudez Jr. et al., "North Korea's Camp No. 25 Update-2" (Washington, D.C.: Committee for Human Rights in North Korea, Nov. 29, 2016). <a href="https://www.hrnk.org/uploads/pdfs/ASA\_HRNK\_Camp25\_Update2.pdf">https://www.hrnk.org/uploads/pdfs/ASA\_HRNK\_Camp25\_Update2.pdf</a>; Joseph S. Bermudez Jr., "North Korea, Jun. 5, 2014). <a href="https://www.hrnk.org/uploads/pdfs/Camp%2025%20Update%20Good.pdf">https://www.hrnk.org/uploads/pdfs/Camp%2025%20Update%20Good.pdf</a>; Joseph S. Bermudez Jr. and Micah Farfour, "North Korea's Camp No. 25" (Washington, D.C.: Committee for Human Rights in North Korea, Feb. 25, 2013). <a href="https://hrnk.org/uploads/pdfs/HRNK\_Camp25\_201302\_Updated\_LQ.pdf">https://hrnk.org/uploads/pdfs/HRNK\_Camp25\_201302\_Updated\_LQ.pdf</a>.
- UN Human Rights Council, *Report of the commission of inquiry on human rights in the Democratic People's Republic of Korea*, UN Doc. A/HRC/25/63, February 7, 2014, p. 14. <a href="https://www.ohchr.org/en/hr-bodies/hrc/co-idprk/reportofthe-commissionof-inquiry-dprk">https://www.ohchr.org/en/hr-bodies/hrc/co-idprk/reportofthe-commissionof-inquiry-dprk</a>
- **19** Ibid.
- **20** Ibid., p. 12.

## **FEBRUARY 17, 2024**





**HRNK** is the leading U.S.-based bipartisan, non-governmental organization in the field of North Korean human rights research and advocacy, tasked to focus international attention on human rights abuses in that country. It is **HRNK**'s mission to persistently remind policy makers, opinion leaders, and the general public in the free world and beyond that more than 20 million North Koreans need our attention.

Since its establishment in 2001, **HRNK** has played an important intellectual leadership role on North Korean human rights issues by publishing over 50 major reports (available at **https://hrnk.org/publications/hrnk-publications.php**). **HRNK** became the first organization to propose that the human rights situation in North Korea be addressed by the UN Security Council. **HRNK** was directly, actively, and effectively involved in all stages of the process supporting the work of the UN Commission of Inquiry. **HRNK** has been invited numerous times to provide expert testimony before the U.S. Congress. In April 2018, the UN Economic and Social Council (ECOSOC) granted **HRNK** UN consultative status.

For media inquiries, please contact **Executive Director Greg Scarlatoiu** at +1 202.499.7973 or by e-mail at **executive.director@hrnk.org**.

All satellite imagery in this document: Maxar